


Kendrick 20 of Claiborne Parish




20.00 Acres / \$50,000.00

Kendrick 20 of Claiborne Parish is a 20 acre recently cut lot just 2 miles south of Haynesville on Highway 79. This lot will make a beautiful homesite with ample opportunity for hunting and timber investment. This lot has utilities and is priced to sell at \$ 50,000.



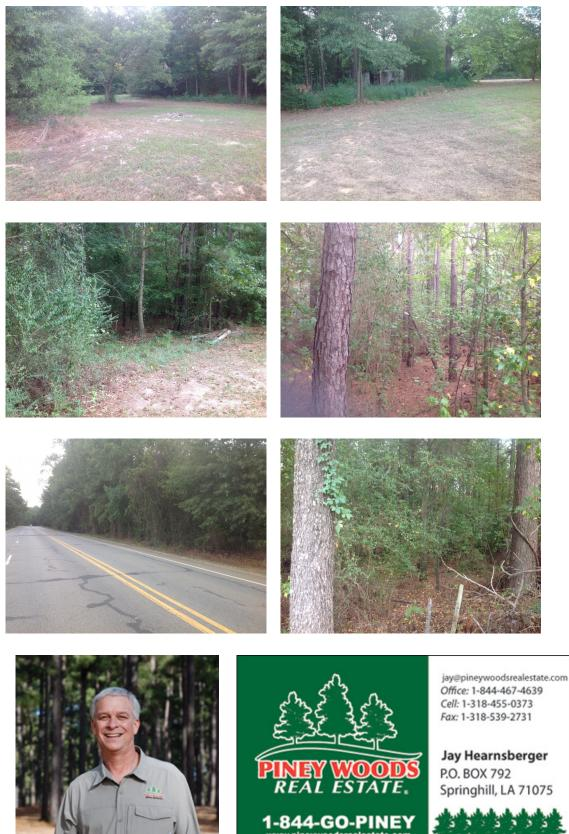


Kendrick 20 of Claiborne Parish Aerial





Kendrick 20 of Claiborne Parish Images








Kendrick 20 of Claiborne Parish Details

Hwy 79 Haynesville, Louisiana 71038 Claiborne Parish

Longitude:	-93.10700678
Latitude:	32.92973293
Electricity:	0 - 0.4 miles;
Gas:	0 - 0.4 miles
Waste:	None
Water:	Community
Services:	Satellite Telephone
Activities:	Hunting Atv
	Horseback Riding
	Family Camping
	Camping
Acres:	20.00
Fencing:	NO
Trees:	Heavy
Waterfront:	Creek
Adjacent Owner:	Private
Road Surface:	Blacktop/Asphalt
Terrain:	Varied






jay@pineywoodsrealestate.com

Springhill, LA 71075



Kendrick 20 of Claiborne Parish Vicinity (Zoomed Out)





Kendrick 20 of Claiborne Parish Vicinity (Zoomed In)

